
Clough Pike

Anderson Township was established in 1793, ten years before Ohio became a state. It was the only portion of Hamilton County included in the Virginia Military District, land between the Little Miami and Scioto rivers given to Virginia to pay its Revolutionary War soldiers.


The township, Clough Creek and Clough Pike were named for Richard Clough Anderson (1750-1826), principal surveyor of the district who opened his office in Louisville, Kentucky, in 1784.

The land along Clough Pike was predominately farmland until the 1950s. A photograph from the late 1890s of the Wolfer family farm shows the buildings and fields along a narrow dusty Clough Pike. Today the rebuilt farm house is an office building at 6740 Clough Pike.







Richard Clough Anderson (1750-1826) surveyor general of the Virginia Military District.



The Adam Young log house once stood on Clough Pike. In this photo from the early 1900s it had been abandoned, like many of the settlers' small log homes which were taken down, abandoned or used in other homes.



Clough Crossings Restaurant in 2006. The building was formerly a school. By C. Wallace. 100 C



Clough School District 7, built in 1874, now Clough Crossings


-Uniontown School



Children's Day in June 1924 at the Clough United Brethren Church. This church building at the intersection of Clough Pike at State Road remained in service until the 1960s.

School House


Chaff



at 6740 Clough Pike.



The Clough Baptist Church, built in 1820 along Clough Creek near Bridges Road, was used by various church groups in the 1800s. It was no longer in use in this 1905 photo.



Dedication day of the new Clough United Brethren Church on Clough Pike at State Road was May 8, 1921. The former church on this site had been destroyed in a fire in 1920. Stone House



Mount Summit District 8 School, built in 1891 on Clough Pike east of Nagel Road. An earlier school operated on this site but was destroyed by fire.




Teacher Elsie Harmon (top center) and her pupils at Mount Summit District 8 School pose for a photograph in 1928.

Mount Summa




Edward Keel is photographed hauling a full load of vegetables to market from his farm on Eight Mile Road in this ca. 1910 image.



established around 1830 as a privately-operated toll road and was acquired in 1912 by Hamilton County. Photo shows workers undertaking road repair.

NGINNATAWARERWORKS



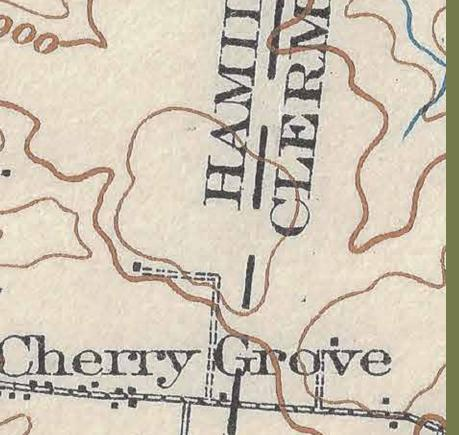
The Weil Blacksmith Shop on Clough Pike in 1900 near the intersection with Bogart, which is now Berkshire Road.



Family portrait from about 1891 of William Godfrey Wolfangel with his wife Mary and their children in front of their house on Wolfangel near Clough Pike.



William Godfrey Wolfangel with his wife Mary pose on the steps of the new large addition to the original home on Wolfangel near Clough in a photo about 1900. The home is still occupied today.



Map source:

Department of the Interior U.S. Geological Survey Ohio - Kentucky, East Cincinnati Quadrangle Surveyed in 1898 Edition of 1914, reprinted 1936 Polyconic projection. North America datum. Note: Present-day road and place names have been added to the map.

APPROXIMATE MEAN DECLINATION 1912.

23